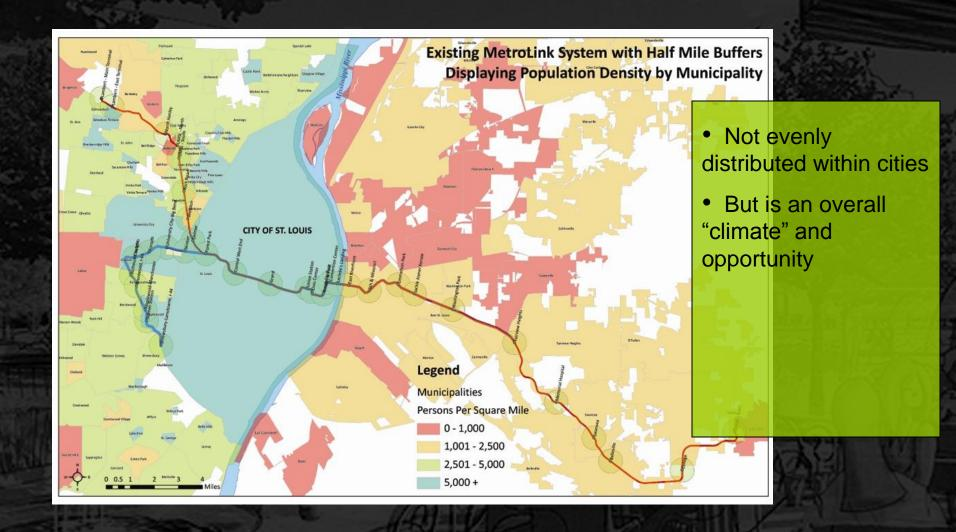
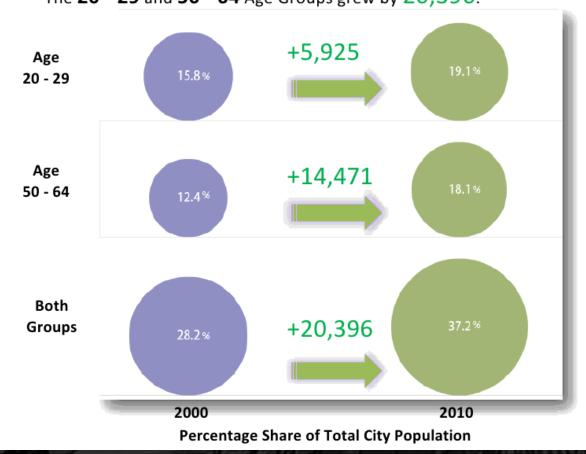


Population Density Along MetroLink by Municipality



Demographic Opportunity

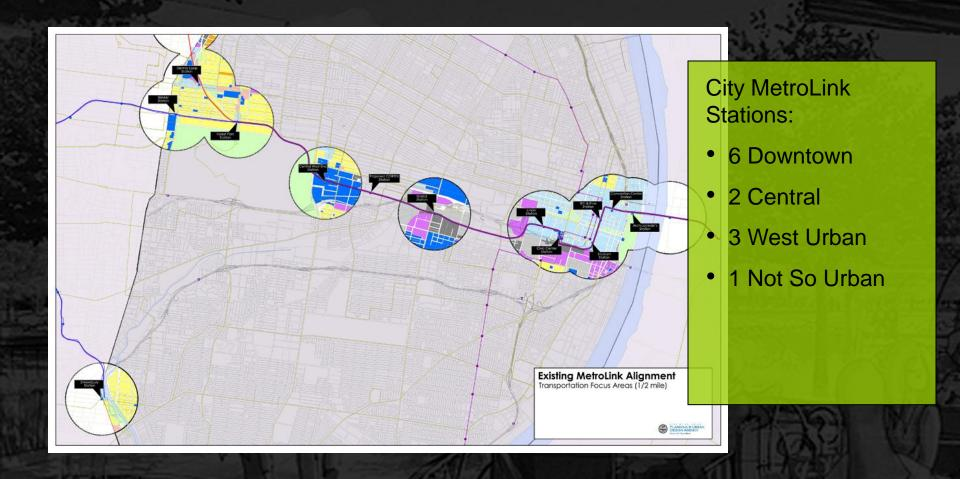
Despite a Total Population Loss in St. Louis of 28,895 from 2000 to 2010, The 20 - 29 and 50 - 64 Age Groups grew by 20,396.



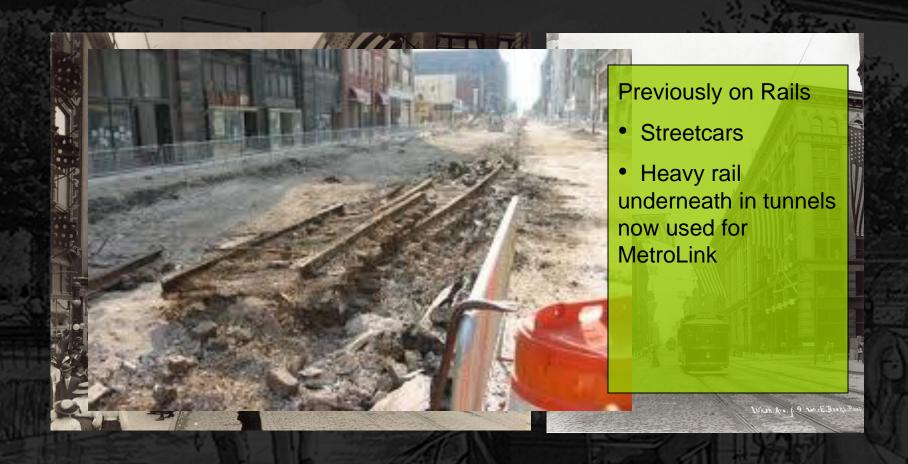
MetroLink Prom - Courtship with Generation Y



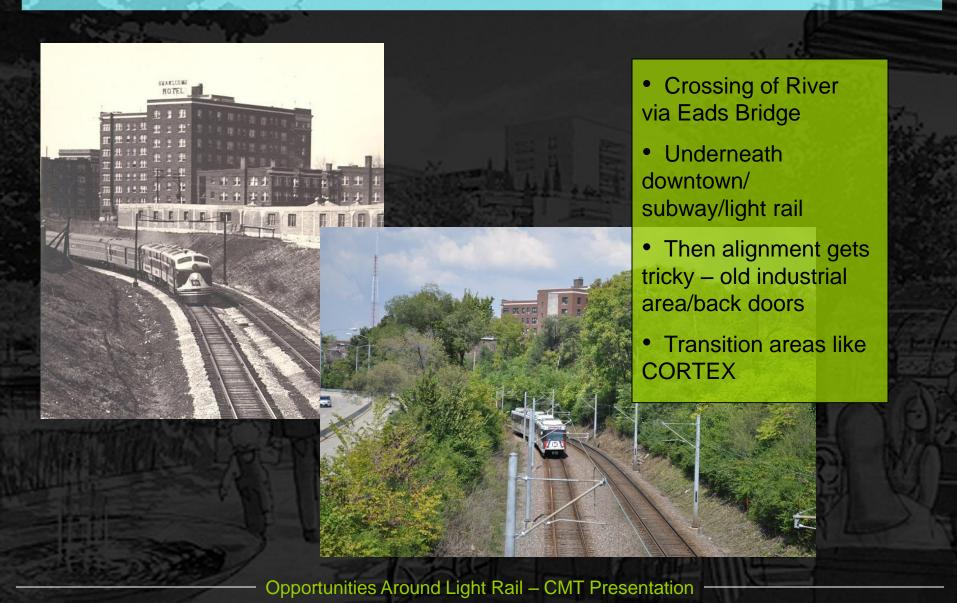
MetroLink Station Areas within the City of St. Louis




Downtown - Has Been TOD



Railroad & Land Use Legacy



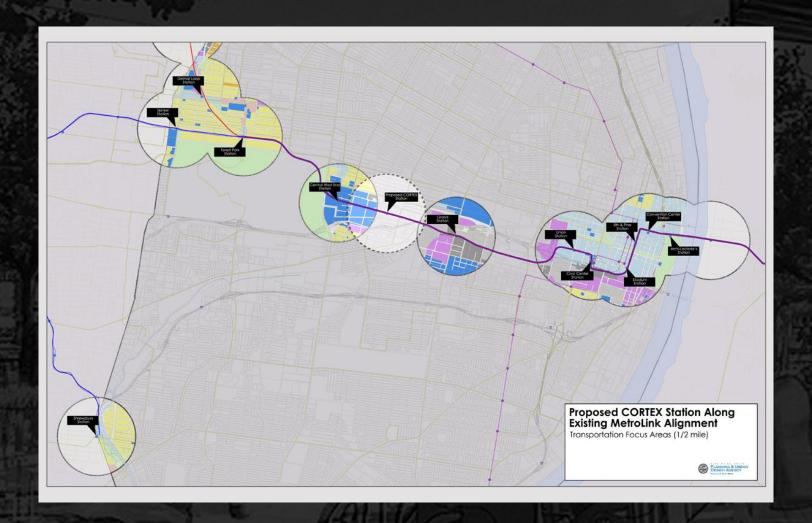
Existing Corridor has its Challenges



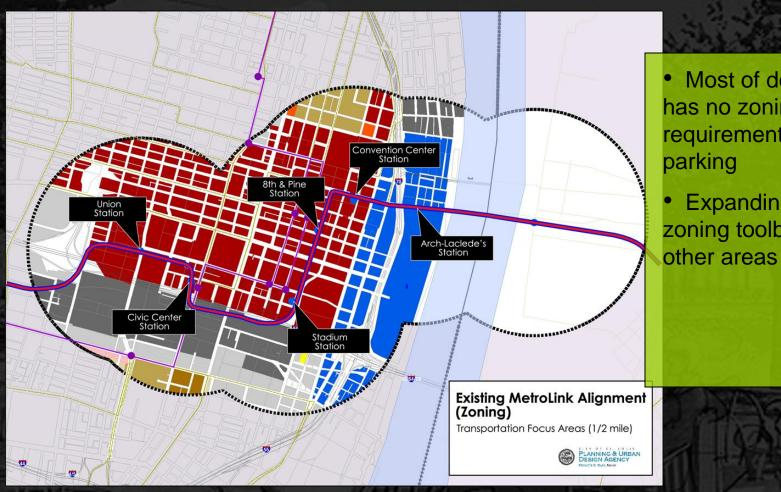




Proposed CORTEX Station – Land Use Transformation

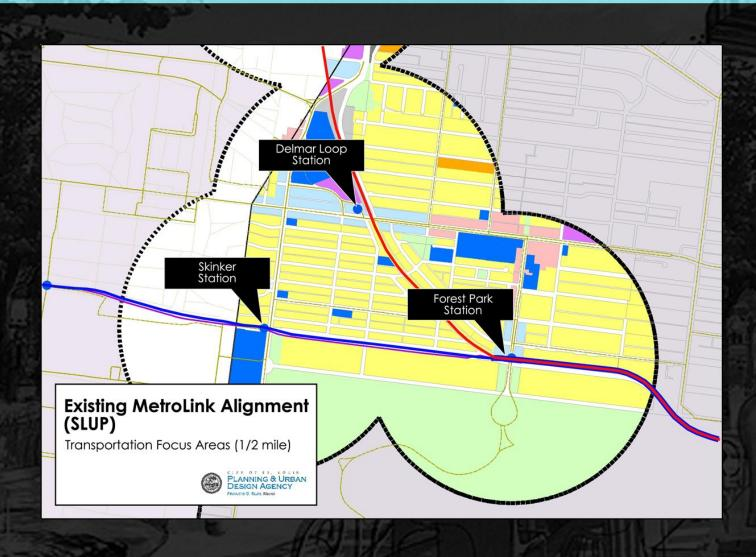


Downtown Stations

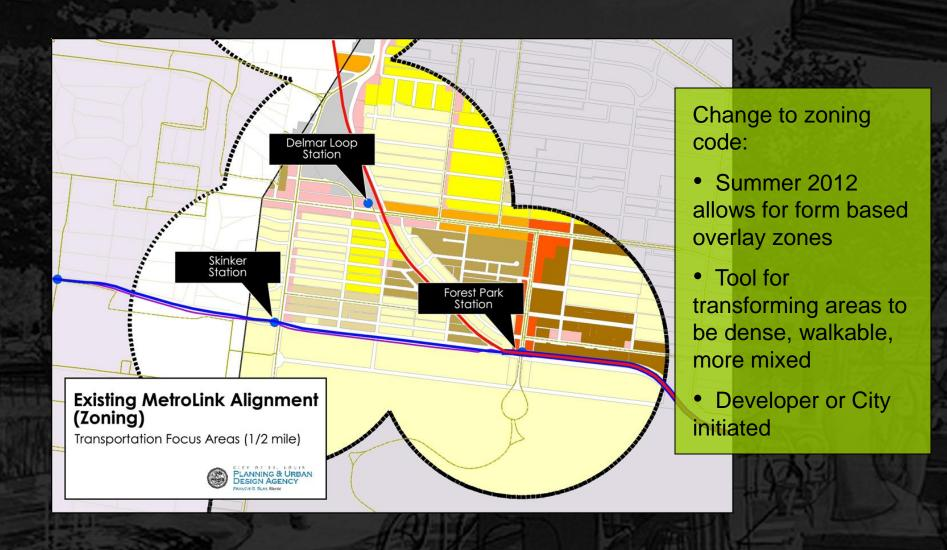


- Most of downtown has no zoning requirement for
- Expanding the zoning toolbox in

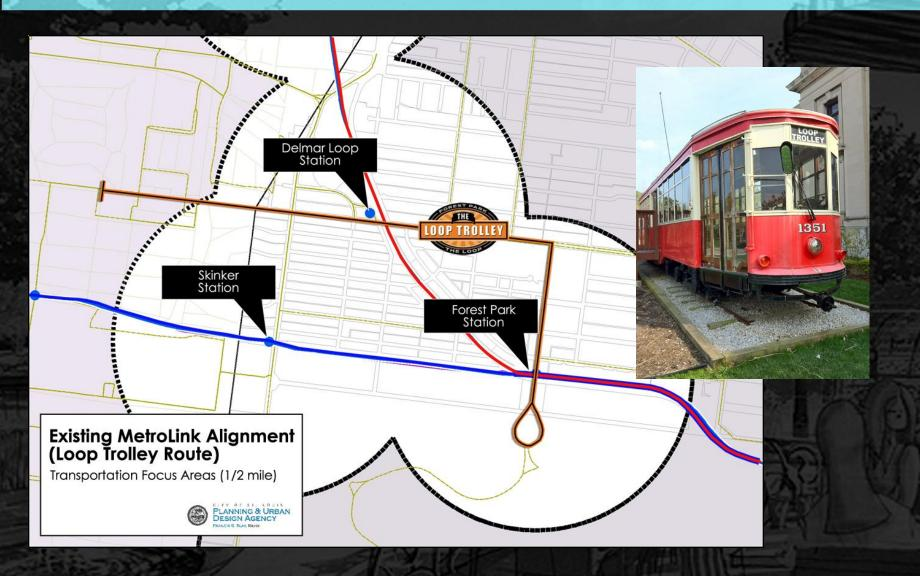
Delmar/Forest Park Stations – Considering as One Development Area



Delmar/Forest Park Stations



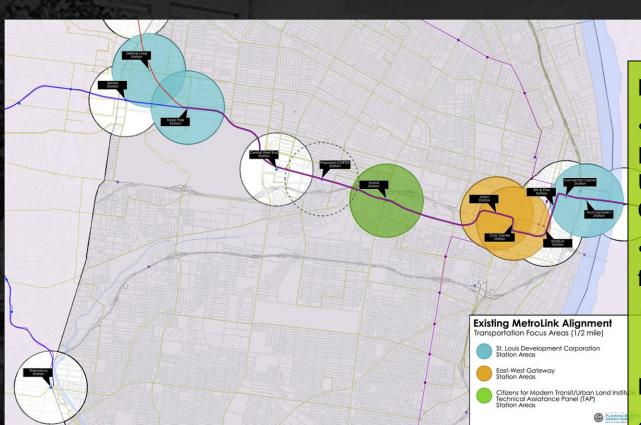
Loop Trolley Route



Vacant & Metro Owned Land



Next Steps



Next Steps:

- EWGCC –
 Development Plan for Union Station/ Civic Center
- City/SLDC RFP soon for Development Plan for
 - Delmar/Forest Park
- Arch/Laclede's Landing
- CMT/ULI TAP for Grand

